410 FRANKLIN STREET NW, 20001 **BZA APPLICATION FOR SPECIAL EXCEPTIONS**

PROJECT TEAM

OWNER -	TIM BAIRD E-mail: tbaird83@gmail.com
	P: 617.823.1929
ARCHITECT -	AXIS ARCHITECTS
	Contact Person - Shahnur Bostan
	E-mail: sbostan@axis-architects.com
	P: 202.361.8811

VICINITY MAP



DRAWING INDEX

Sheet Number	Sheet Name
A001	COVER SHEET
A002	SITE CONTEXT AND SITE PLAN
A003	1ST AND 2ND PROPOSED PLANS
A004	3RD LEVEL PROPOSED AND ROOF PLAN
A005	BUILDING SECTION
A006	EXISTING FRONT ELEVATION
A007	PROPOSED FRONT ELEVATION
A008	EXISTING WEST ELEVATION
A009	PROPOSED WEST ELEVATION
A010	PROPOSED BACK ELEVATION
A011	SUN STUDY- JUN.21
A012	SUN STUDY - SPRING/FALL EQUINOX
A013	SUN STUDY - DEC.21

PROJECT DESCRIPTION:

The Applicant plans to alter, renovate and expand the existing two story single family townhouse located at RF-1 zone by constructing a third floor and extending the existing building to the rear with a 5'x10' addition. The converted building will contain two units (flats) as allowed by RF-1 Zoning. The special exceptions is requested from the rear yard and lot occupancy requirements.

ZONING INFORMATION Square : 0510

Lot: 0139 Zone: RF-1 ANC: 6E SMD: 6E02 Lot Area : 605sf Lot Width : 11 feet

	Existing	Propo
Lot occupancy	61%	69.2%
Rear Yard	13 ft	13 ft
Height	23.66 feet	33.5 f
Pervious Surface	N/A	N/A
Number of Units	1	2
Parking Space	0	0
•		

osed % feet

SPECIAL EXCEPTIONS IN ACCORDANCE TO SUBTITLE X SECTION 9 ARE REQUESTED FOR THE FOLLOWING 1. Subtitle E Section 304.1 - Allowed max. lot occupancy for RF-1 per table E 304.1 is %60. Per Subtitle E Section 5201.3 (e) BZA may approve lot occupancy of all new and existing structures on the lot up to a maximum of seventy percent (70%). Proposed - Existing lot occupancy is at %61. Lot occupancy with the new addition to be %69.2.

2. Subtitle E Section 306.1. - A minimum rear yard of twenty feet (20 ft.) shall be provided in the RF-1 zones. Proposed - Existing rear yard is at 13 feet. The proposed addition will maintain the existing rear yard at 13 feet.

EXISTING SITE PLAN

FIELD WORK DATE: 4/23/2018



CONTEXT



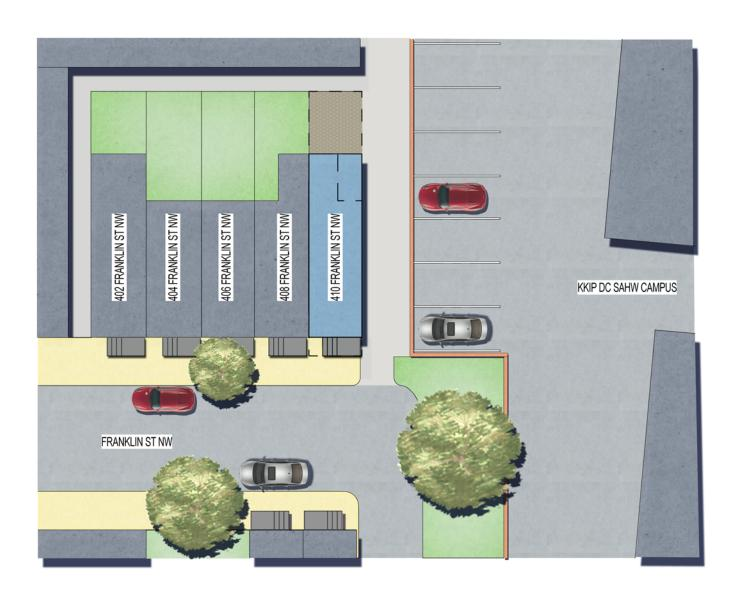


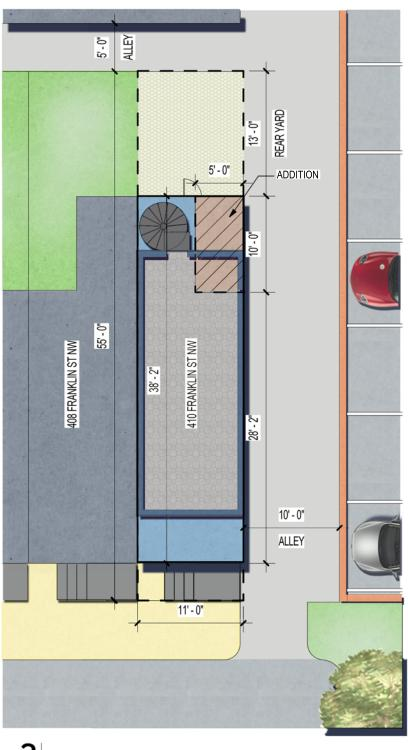
410 FRANKLIN ST NW, 20001

COVER SHEET

DRAWINGS ARE FOR CONCEPT ONLY AND SUBJECT TO CHANGE

REVISION HISTORY: (REV.0 4/30/2018) LOCATION DRAWING LOT 139 SQUARE 510 WASHINGTON D.C. SCALE: 1"= 20' DATE: 4/22/18 FRANKLIN STREET N.W. 11.00 5' ALLEY DATE 12/21/2018 PROJECT Nº SHEET NUMBER A001 Board o SCALE t of Columbia Di 2018-040 CASE NO.19903





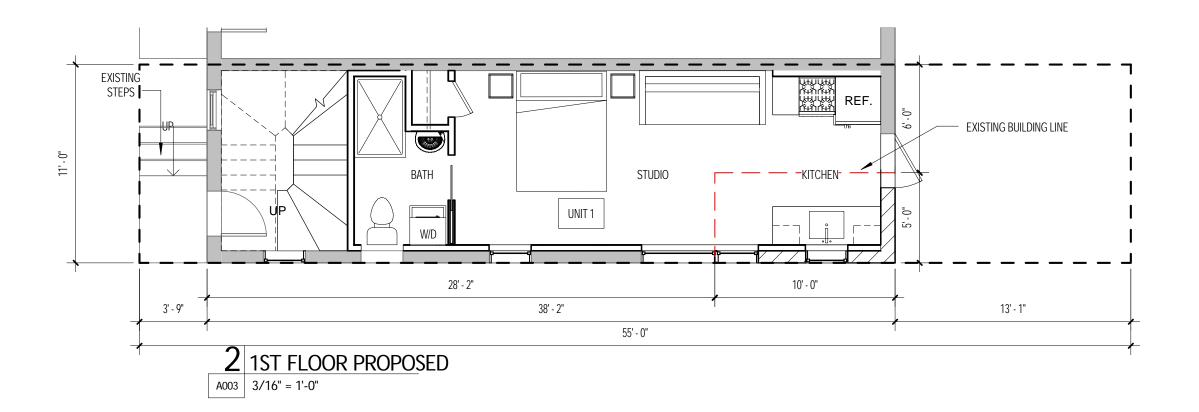


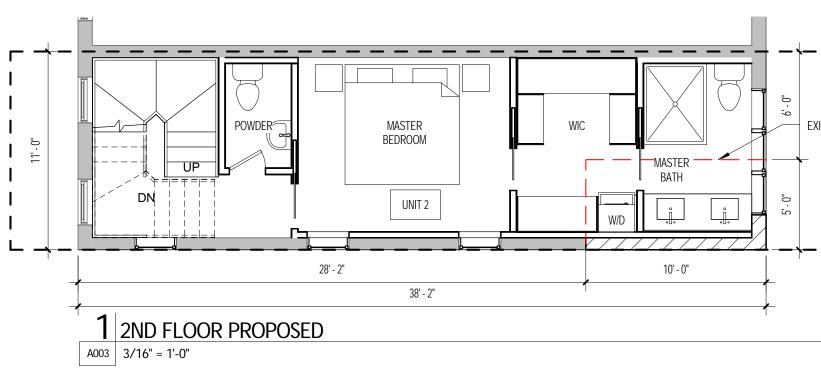




410 FRANKLIN ST NW, 20001 SITE CONTEXT AND SITE PLAN

DATE 10/11/2018	PROJECT №	SHEET NUMBER
SCALE As indicated	2018-040	



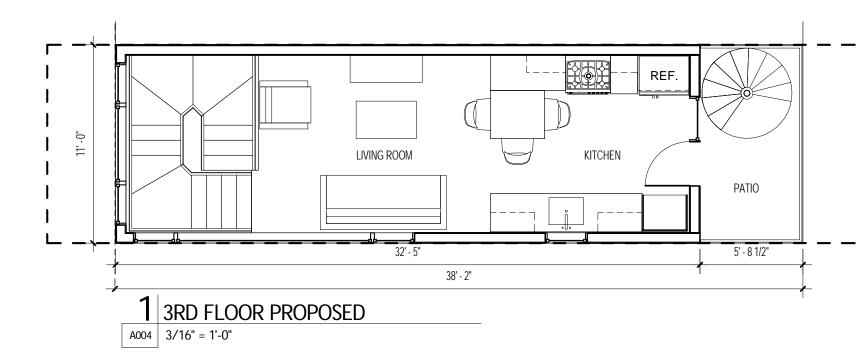


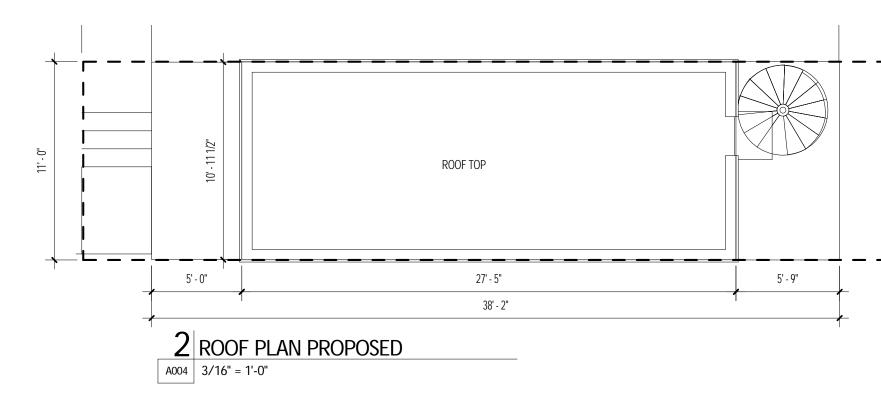


DRAWINGS ARE FOR CONCEPT ONLY AND SUBJECT TO CHANGE

DATE 10/11/2018	PROJECT №	SHEET NUMBER
SCALE 3/16" = 1'-0"	2018-040	

EXISTING BUILDING LINE

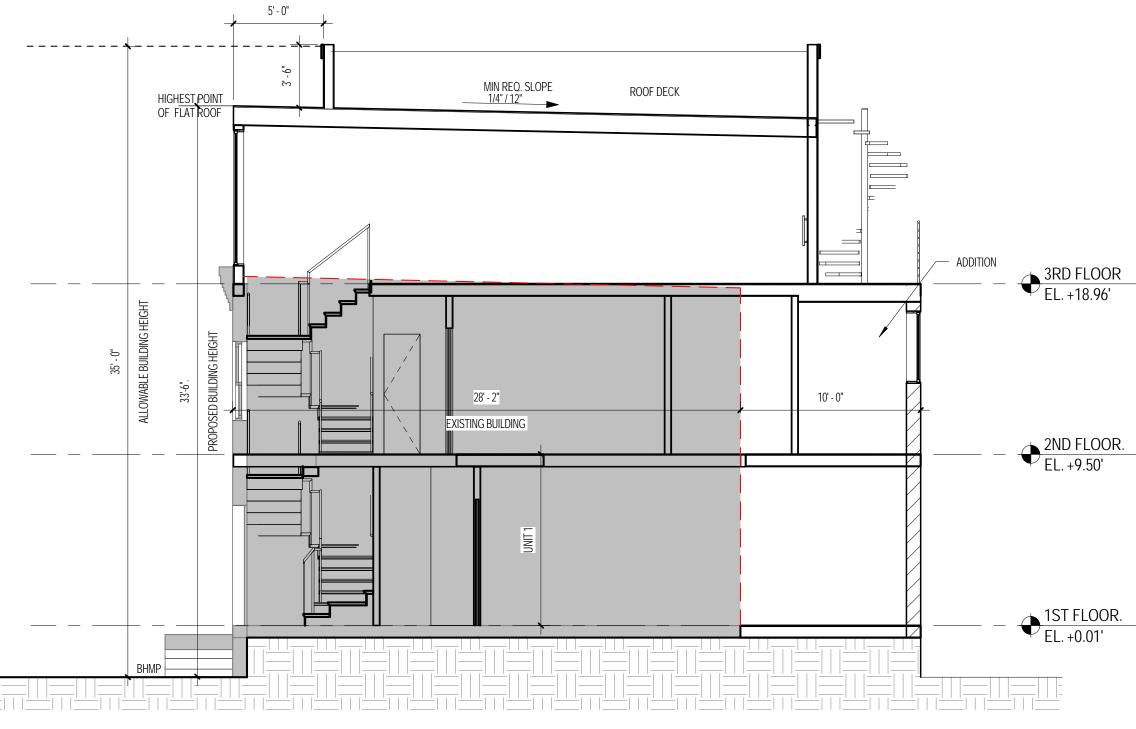






410 FRANKLIN ST NW, 20001 3RD LEVEL PROPOSED AND ROOF PLAN

DATE 10/11/2018	PROJECT №	SHEET NUMBER
SCALE 3/16" = 1'-0"	2018-040	



1 LONGITUDINAL SECTION A005 3/16" = 1'-0"

410 FRANKLIN ST NW, 20001

BUILDING SECTION



DATE 12/21/2018	PROJECT №	SHEET NUMBER
SCALE 3/16" = 1'-0"	2018-040	





DRAWINGS ARE FOR CONCEPT ONLY AND SUBJECT TO CHANGE



IS

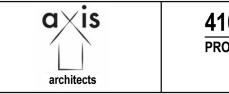
DATE 10/11/2018	PROJECT №	SHEET NUMBER
SCALE 3/16" = 1'-0"	2018-040	



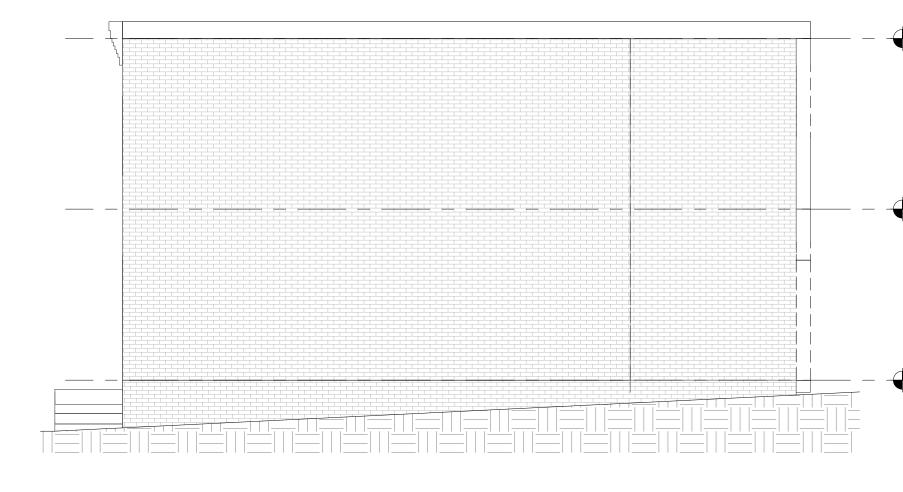
• 2ND FLOOR. EL. +9.50'







PROPOSED FRONT ELEVATION








410 FRANKLIN ST NW, 20001 EXISTING WEST ELEVATION

DRAWINGS ARE FOR CONCEPT ONLY AND SUBJECT TO CHANGE

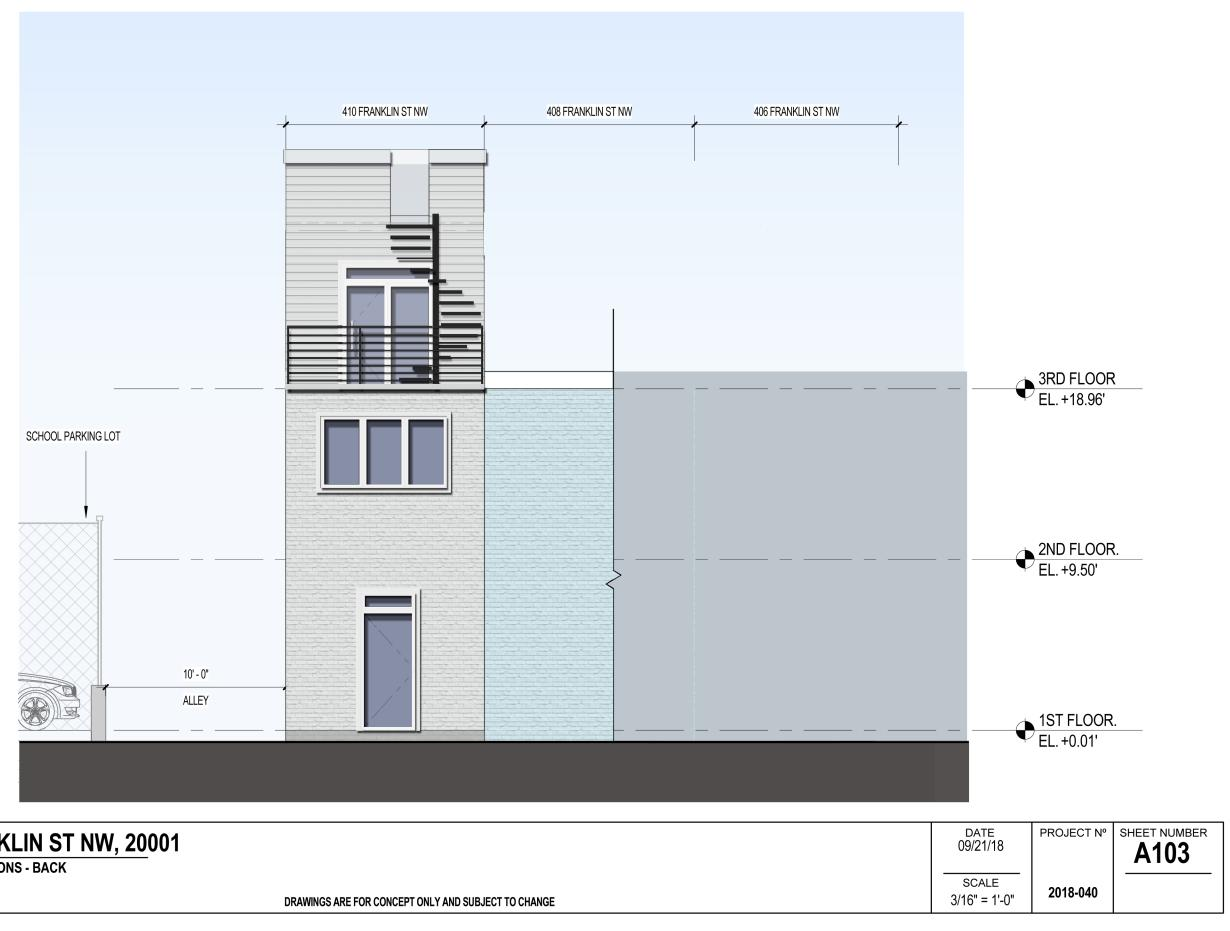
DATE 10/11/2018	PROJECT №	SHEET NUMBER
SCALE 3/16" = 1'-0"	2018-040	

+ 1ST FLOOR. EL. +0.01'

€ 2ND FLOOR. EL. +9.50'



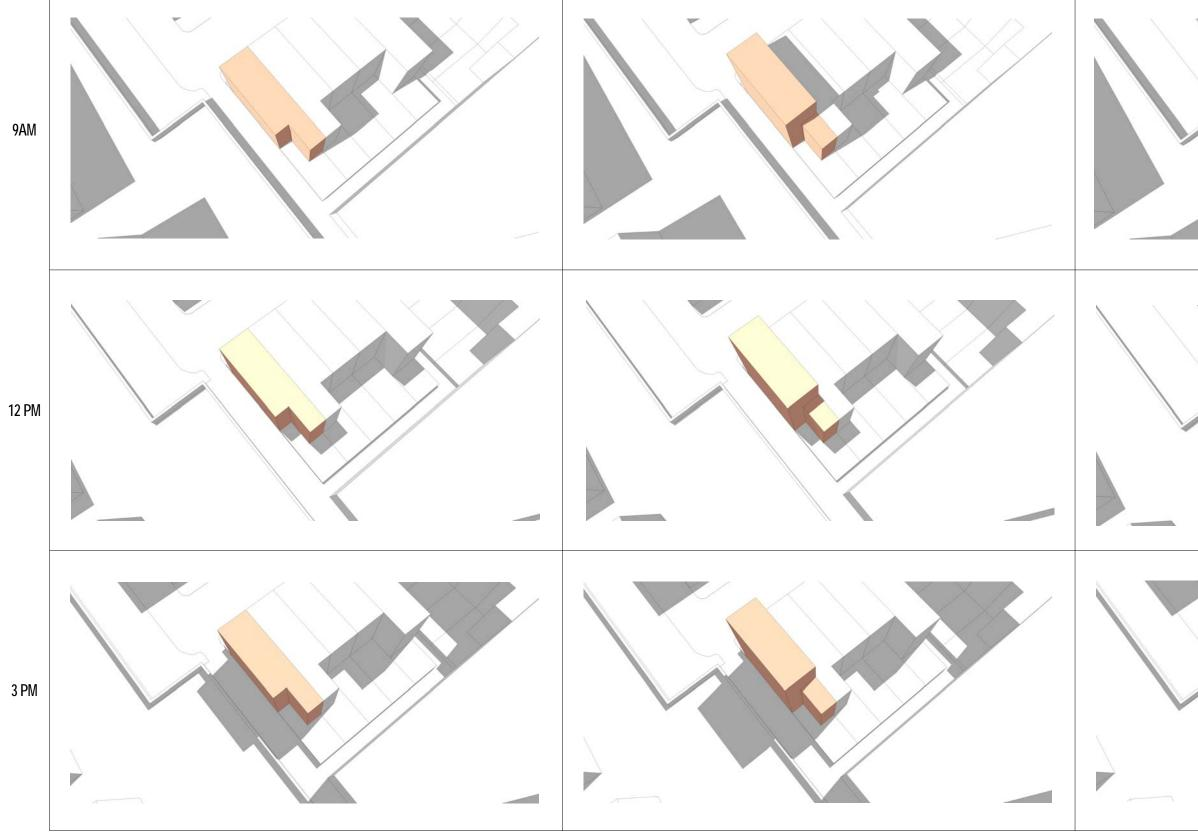


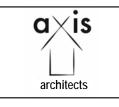






BY RIGHT BUILDING



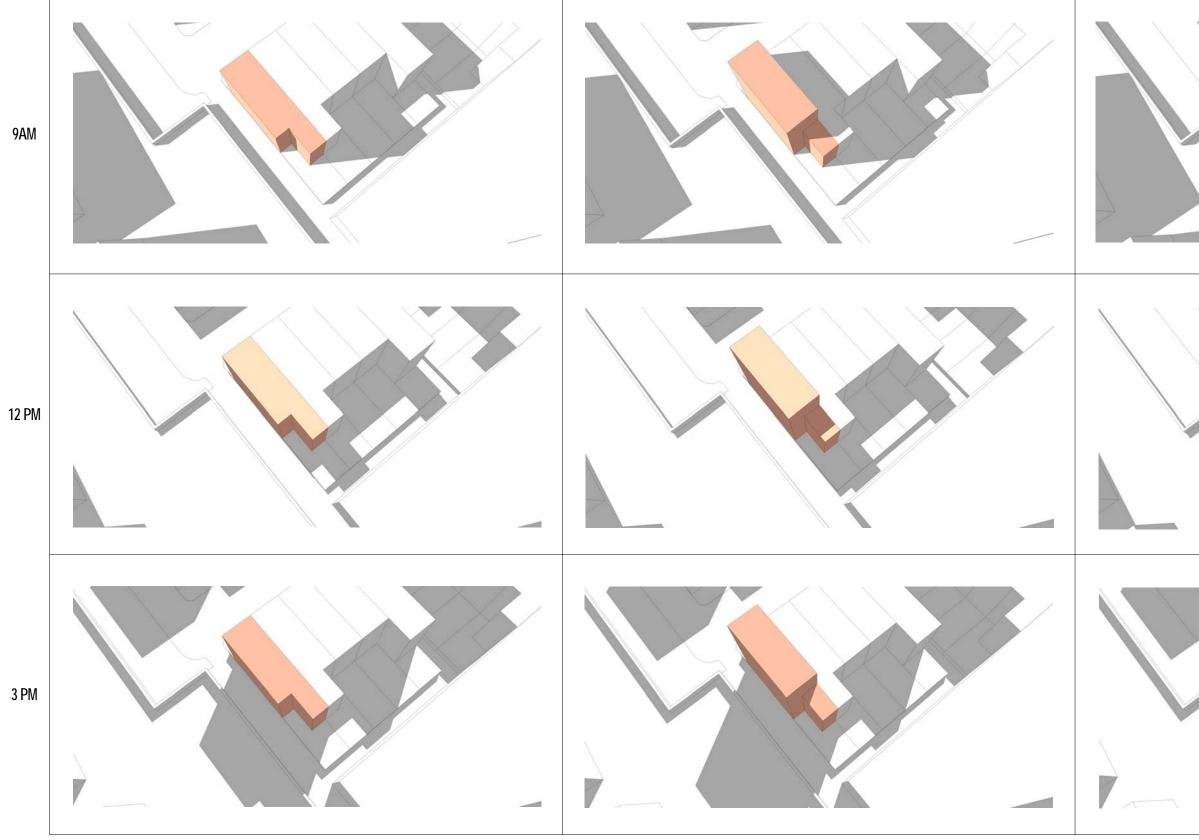


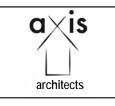
410 FRANKLIN ST NW, 20001 SUN STUDY- JUN.21

PROPOS	ED BUILDING		
	DATE 10/11/2018	PROJECT №	SHEET NUMBER
	SCALE	2018-040	



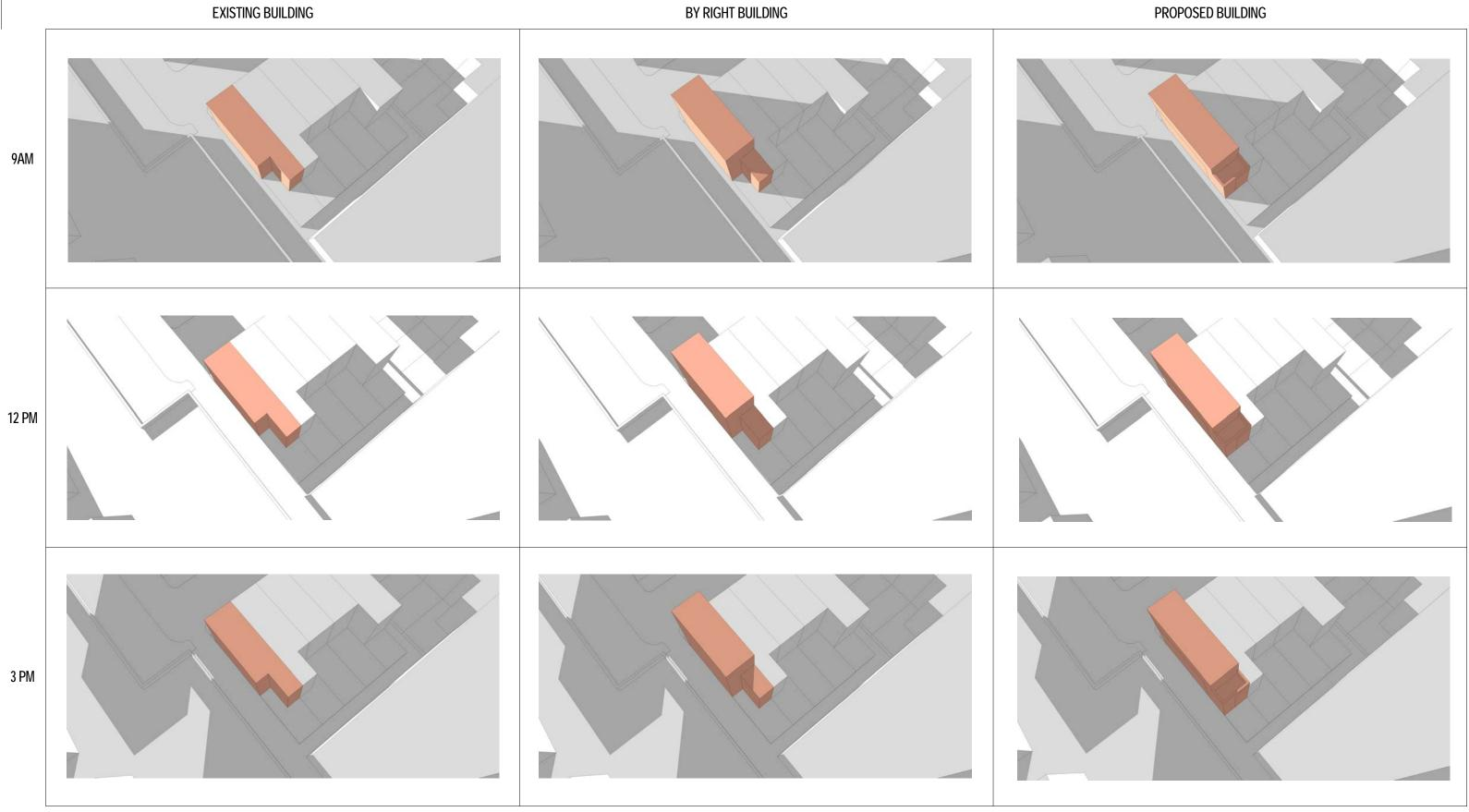
BY RIGHT BUILDING





410 FRANKLIN ST NW, 20001 SUN STUDY - SPRING/FALL EQUINOX

DATE 10/11/2018 SCALE	PROJECT № 2018-040	SHEET NUMBER





410 FRANKLIN ST NW, 20001 SUN STUDY - DEC.21

DATE 10/11/2018	PROJECT №	SHEET NUMBER
SCALE	2018-040	